







**Figure XI-2:
Bear River
Watershed**

Land Cover



-  Watershed Boundary
-  Streams & Rivers
-  Major Highways
-  Local Roads
-  25 Foot Contours
-  Lakes & Reservoirs

04/07/04



PLACER LEGACY

